Worcester Cathedral Landscape Masterplan

for the Dean and Chapter Jan 2022

Landscape Architecture & Design

landscapeprojects

document	Landscape Masterplan	
status	Final Draft for Review	
author	NS-SB	
date	22-01-31	

31 Blackfriars Road Salford Manchester M3 7AQ PHONE: 0161 839 8336 FAX: 0161 839 7155 EMAIL: postalandscapeprojects.co.uk

This document

- on is the Draft Landscape Masterplan for Worcester Cathedral, drawn up Landscape Projects
 Landscape Architects for the Dean and Chapter at Worcester Cathedral
- O2 The document is a response to the need of the Cathedral to better understand the landscape of the Cathedral Precinct, in order to establish a context for future change. It is NOT a definitive Precinct Masterplan for the Cathedral, rather it is a review focussed on the landscape of the precinct, its character, historic development and current significance and value. It should be seen as a necessary first step to further work to establish a more comprehensive Masterplan for the Cathedral and its precinct, which will take account of the buildings and infrastructure.
- O3 Landscape Projects Landscape Architects was commissioned on 2021 to carry out a landscape appraisal of the Worcester Cathedral Precinct. leading to a landscape masterplan.
- O4 Landscape Projects staff have extensive experience of advising on landscape matters in the context of Cathedrals; our staff are members of Cathedral Fabric Advisory Committees, and have completed the implementation of landscape and access projects in the grounds of Cathedrals, most recently at Lincoln Cathedral.

Contents

	Executive Summary	4
1.0 1.1 1.2 1.3	Introduction The Need for Change Significance and Value Vision	6 8 10 12
2.0 2.1 2.2	The Cathedral Precinct Historical Development Landscape Character	14 16 18
3.0 3.1 3.2	Landscape Improvements Precinct-wide Site Specific Improvements	37 38 40
4.0	Illustrative Masterplan	54
5.0 5.1	Appendix Baseline Information	

Executive Summary

- 1 Worcester Cathedral has been at the heart of life in Worcester and the Severn Valley since its foundation in the 10th century. It's physical presence, high on the bank of the River Severn, looking out to the Malverns, and at the south end of the High Street, make the building a much-loved landmark. The Cathedral provides a place for worship, a social place for thoughtful interaction and learning, and inspirational place with beautiful spaces, artefacts and a musical tradition of international repute.
- The Cathedral Precinct as a landscape is not easy to understand; its monastic origins are discernable in the cloister and college green areas, and the remains of the Close Wall and gates. Its continuing role as a place of learning is visible in the many houses and gardens for clergy, staff and Kings School. Major transformations in the 19th century swept away buildings on the west side of the cathedral to create the riverside gardens and dramatic (but underused) West Front. And attempts to relieve traffic congestion on the route to the Bridge led to the destruction of the Close Wall and buildings to the north of the cathedral, and subsequently the effective severance by dual carriageway of the Cathedral from its city to the north.

- 3 This report finds that the precinct of the Cathedral is
 - a very attractive landscape, providing a setting for the Cathedral, a park-like place with promenade walkways and views, a greenspace at the heart of the City and a busy working environment for Cathedral Staff and Kings School.
 - made up of a four distinctive landscape areas:
 - the College Yard
 - College Green
 - West Front / Riverside Gardens
 - Old Palace
 - a listed landscape (as the curtilage of a Grade 1 listed building) and a Scheduled Ancient Monument.
 - blessed with some significant monuments and trees but is in places overgrown and plagued by anti-social behaviour
 - dominated on its north side by the intrusion of the A44 trunk road, which brings with it noise, visual clutter and car parking misuse.
 - provided with many pathways, but their surfaces vary widely in material and condition.
 - failing to provide access for all people, and is not well-signed
 - failing to provide a clear sense of welcome to visitors and connect them to the main entrance

points to the Cathedral

- missing opportunities to further embed the Cathedral in the life of the City, eg as an attractive greenspace, eg as part of walk between the City Centre and the Riverside
- struggling to prepare for post-Covid and climate change, and finding a sense of direction about what the Precinct is FOR.

- The report recommends that changes are planned to the overall Cathedral Precinct which will:
 - enhance the sense of unity and coherence of the Precinct landscape through
 - better definition of entrance points and gateways
 - introduce precinct-wide signage and wayfinding
 - providing welcoming places for safe social interaction
 - improve accessibility through the precinct and beyond
 - encourage active travel and gradually reduce onsite car park provision
 - improve biodiversity, surface water management, lighting
 - improve interpretation /opportunities for learning and training

- 5 The precinct's four landscape character areas should be managed carefully to retain and enhance their distinctive character:
- Old Palace gardens. The garden of the Bishops of Worcester, with a grand forecourt and hedged formal lawn, with adjoining herbaceous borders and orchard terraces
- Riverside Gardens and West Front as a promenade landscape among ruins, and a gathering point at the west front, where people enjoy the fine views over the river and to the Malverns, and relax on lawns and terraces. Long term aspiration to extend promenade gardens north to Old Palace riverfront.
- College Green as a tranquil tree-lined lawn, surrounded by enclosed gardens and yards, where visitors encounter the monastic history of the Cathedral, and its continued activity in the present day.
- College Yard as a "green square", a place of welcome, a place where the city remembers its people, and where the Cathedral and city come together to mark the yearly cycle of events.

- 6 The report outlines three Implementation Proiects:
 - College Yard access improvement project
 - Cathedral south side access improvement project
 - Cathedral West Front and Riverside Gardens access improvement project
- The scope, extent and character of these projects are shown on an Illustrative Masterplan.

Introduction | Background

The Need for Change Significance Vision

1. Background: The Need

with a particular character and culture. Usually found in the heart of fine cities where they provide valuable greenspace, they perform the role of a park, a place for social interaction, a place for memory and contact with living history and tradition, and a place where people can come into contact with the mission of the Church. At Worcester, the Cathedral Precinct provides a wonderful example of this multi-functional land-scape, in a spectacular setting between the River Severn and the City centre.

Note: The word "Precinct" is used to denote the area around the Catehdral which is owned by the Chapter. The boundary (the 'green line') is that defined by the FAC and approved by CFCE under the Care of Catehdral Measire 1990

1.1.1 Need

At Worcester Cathedral, several factors have coincided to make the need for a landscape masterplan a timely one:

- Change of Use: recent changes in occupation of the Old Palace and Gardens have raised questions about its role in relation to the Precinct
- Access Improvements: a series of discussions between the Cathedral and Worcester City Council have led to ideas about connecting the Riverside Walk with the City Centre by forming a pedestrian route through the Precinct
- Post-Covid : closure of entrances and areas within the Precinct as a response to Covid has

- raised questions about re-opening, and about the role the Precinct can provide in supporting peoples well-being in post-covid times.
- Climate Resilience: initiatives such as Eco-Church have been embraced with enthusiasm at Worcester Cathedral, inspiring a new look at how the Precinct can contribute to climate change.
- 1.1.2 Led by the Dean, members of the Chapter, The Surveyor of Fabric, Staff and Fabric Advisory Committee at Worcester have begun to explore these issues. In summer 2021, Landscape Projects Landscape Architects was appointed to coordinate responses to these issues by developing a comprehensive Landscape Masterplan.





Poor quality repairs







Fly-parking and clutter

arking and clutter fine paving materials

Plethora of signs

Key Issues

- access from riverside
- access through Dark Alley
- role of Old Palace and Gardens
- arrival and welcome from city
- paving coordination and improvement
- future proofing Cathedral Square
- Cathedral Wall
- access round the Cathedral / Masons Yard
- waste management
- opening up the south slype
- Visitor Centre
- (role of Bishops House)



Ironwork in disrepair



Patchy Lighting



1.2 Significance

1.2.1 The methodology employed in the preparation of the Landscape Masterplan set out to ensure that any proposals and policies respect the special character of the Precinct landscape and the setting of the Cathedral. The commission sought to establish the significance of the Precinct landscape and its features, their value and sensitivity, in order to assess and inform the approach to any changes which may be proposed to the Precinct. This approach established a baseline, which can be used to inform landscape design proposals, and assist in the preparation of future Consent Applications and Heritage Impact Assessments.

1.2.2 Sources of Information

In the first instance the project team for the commission sought out existing information which provides an informed consensus of the value and significance of the Precinct. These included:

- 1.2.3 landscape and heritage designations; :
 - the Precinct is a Scheduled monument (WT 343A)
 - the Precinct is forms the curtilage of several list ed buildings, including: The Cathedral, Old Palace and Edgar Tower (all listed grade 1)
 - The Precinct is within the City Centre Conservation Area
- 1.2.4 Heritage Documentation
 - Worcester Cathedral Conservation Management Plan: Notes and policies regarding the Precinct are included in the Conservation Management Plan for Worcester Cathedral. While the CMP does not include extensive information on the Precinct and its development, it makes notes and has specific policies concerning:
 - Boundary Walls and Paving
 - Traffic and Noise
 - Social Conduct
 - Accessibility
 - Old Palace Conservation: This is mostly concerned with the building and makes brief mention of the gardens.
- 1.2.5 Other Documentation
 - Cathedral Architect : reports and reviews
 - Tree Management Plan

1.2.6 Archive and Site Review

The project team carried out the following actions in order to establish the baseline:

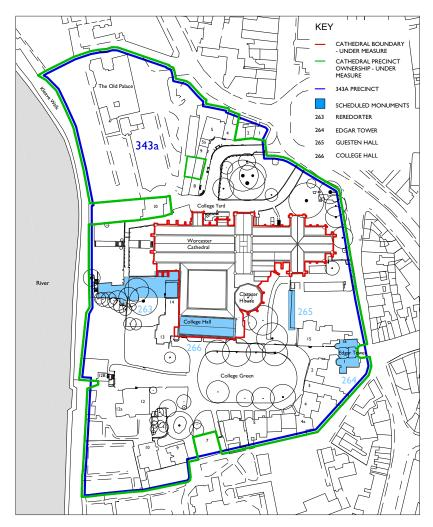
- archive and document review
- site observations, surveys and appraisals
- desktop review of constraints incl archaeology, below ground utilities, levels
- interviews with Cathedral staff

1.2.7 Evaluation

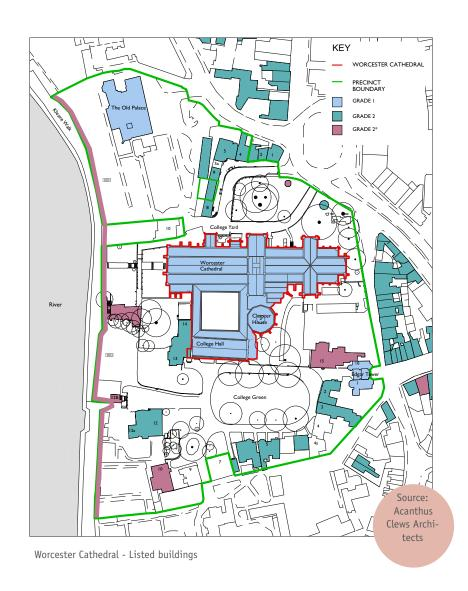
The evaluation of the source information outlined above enabled the team to:

- set out a broad chronology outlining the historic development of the Precinct
- identify characteristics of the Precinct as a landscape, and subsidiary Character Areas.
- establish the key precinct-wide issues which the Landscape Masterplan would need to address
- Identify particular projects which would have a bearing on the future of the Precinct, and provide a preliminary assessment of the issues relating to them.

It is recommended that the CMP is updated to include a history of the Precinct, its significance as a landscape, and policies for its future management



Worcester Cathedral - the "Green Line" and Scheduled Mouments



1.3 Vision

- 1.3.1 The development of Landscape Masterplan has allowed a dialogue to develop amongst the project team and other stakeholders, including the Dean, members of Chapter and the Fabric Advisory Committee, The Cathedral Architect and Cathedral Staff, out of which a consensus view of the future of the Precinct is emerging. The key points are:
 - Unique Landscape: the landscape of the Precinct benefits from a range of settings and spaces (dramatic sweeping riverside, grand mansion and garden, remnants of monastic landscape, green square) which combine to make a unique landscape. Future change should respect its spatial diversity, and enhance access to and enjoyment of it.
 - differentiate: The precinct is a place of tranquillity, commemoration and peaceful interaction which should contrast with the bustling City Centre and raucous Riverside. Future actions should seek to conserve and enhance this difference.
 - define: the Cathedral Precinct was once defined by the Close Wall, and many of the historic gates remain; however there is a lack of definition in the College Yard, and in the future, gateways are likely to be changed or added to provide better access; in all these actions, the sense of definition, and of entering into a special landscape, should be enhanced
 - enhance character: Future changes should respect and enhance the special qualities of the

Precinct. This should be achieved through sitewide enhancements (such as consistent use of paving materials, signage and wayfinding, tree planting management etc) and through careful site-specific design which respects character areas of the Precinct

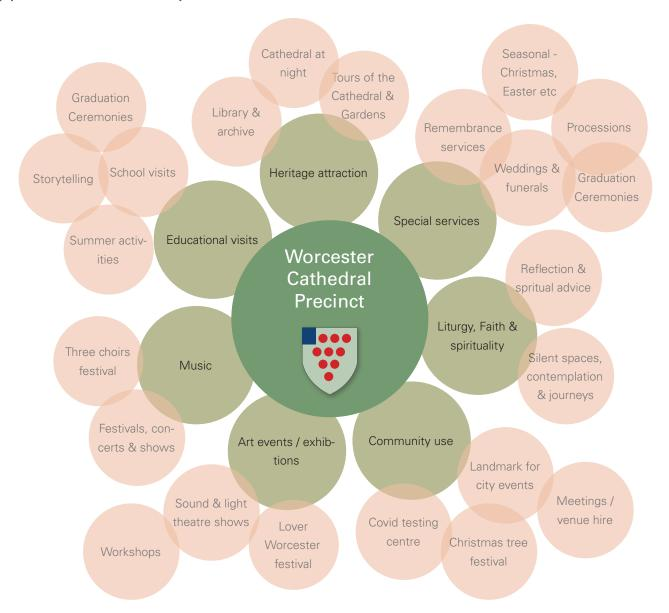
1.3.2 Key objectives are:

- make welcoming: visitors and congregation should feel that the Cathedral extends a welcome to them through the design of the landscape. This will include consideration of arrival points, signage and wayfinding, line-of-sight views and quality of materials and their upkeep.
- make accessible: access to the Cathedral and Precinct must be improved both physically through improvements to paving surfaces and level changes, signage and lighting, and mentally, through making the work of the Cathedral and its many stories apparent and interesting for people not familiar with, or daunted by, the Cathedral and its traditions.
- Make resilient: preparation for climate change and responses to changing patterns of behaviour (encouraging active travel, reducing carbon-use, addressing well-being through contact with greenery and nature, improving biodiversity and flooding capacity) are all opportunities which the Precinct can address.

- Cathedral Precinct as a unique landscape
- differentiate
- define
- enhance character
- make welcoming
- make accessible
- make resilient



The Precinct supports all this activity.....



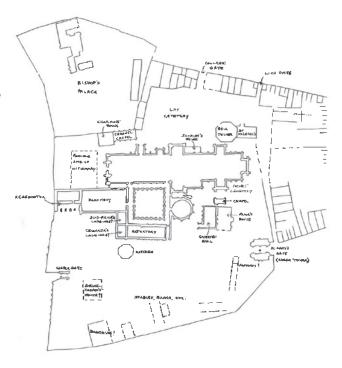
The Cathedral Precinct

2.1 Brief Synopsis of Precinct Development

2.1 The Precinct of Worcester Cathedral has a particular history which is expressed in the land-scape we see today.

The plans adjacent provide a brief synopsis of the key stages in its development.

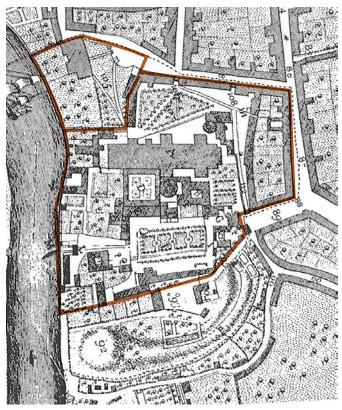
Notes taken from the Conservation Management Plans for the Cathedral and Old Palace



sketch of Monastic Precinct (C Guy)

1. 10th - mid 16th Century

Monastic precinct enclosed in perimeter wall, probably begun in the early 10th century(current layout dates from at least 1460)
Proximity to River Severn limits expansion of precinct to west.
North side of Cathedral services the Bishop (in separate but adjoined residence) and citizens (lay people), including cemetery, St Michaels Church and Bell Tower, accessed through College Gate and Lich Gate
South side of Cathedral services monastic functions, accessible through Edgar Tower and Water Gate.



John Doherty Plan of Worcester 1741

2. Post Dissolution of Monastery Cathedral Close wall intact.

College Yard on N side of Cathedral intact

College Green: Buildings and garden formerly for monastic use on South and West side of Cathedral now occupied by clergy and families, and Kings School.



Plan in Green 1796

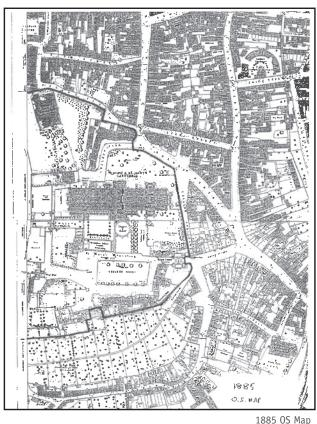
3. Late 18th Century

Cathedral Close wall intact, but plan shows proposed route of new street through Cathedral Precinct

Bishops Palace grounds have been redesigned with formal entrance and terrace beds overlooking river to west.

College Yard on N side of Cathedral intact, but proposed new street shows demolition of St Michaels Church and destruction of intricate formal land-scape and path leading from College Gate to North Porch

College Green and West Front: Continued use of buildings and gardens by clergy and Kings School.



4. Late 19th Century

Cathedral Close wall breached by College Street, bringing busy traffic route into north side of Cathedral

Bishops Palace grounds simplified

College Yard shows inward facing buildings on N side of College Street; College and Lich Gates intact. Simplified informal landscape.

College Green and West Front: Clearance of buildings at West Front and SE corner of Cathedral, opening up access and views to river to create public promenade; opening up views to tower and chapter house from College Green



Current Plan, based on 2021 OS Map

5. Early 21st Century

College Street enlargement and Cathedral Plaza construction destroy College and Lich Gates $\,$

Bishops Palace grounds further simplified; vacated by Bishop. College Yard open to dual carriageway and large open Square. College Green and West Front: Clearance of buildings at West Front and SE corner of Cathedral, opening up access and views to river to create public promenade; opening up views to tower and chapter house from College Green

2.2 Worcester Cathedral Precinct : Landscape Character

2.2.1 A Landscape Character Assessment of the Cathedral Precinct was carried out as part of the Landscape Management commission.

This involved a combination of:

- document review
- site visit and recording
- interviews with Cathedral Staff and other stakeholders.
- 2.2.2 The Landscape Character Assessment recognises that the Cathedral Precinct, while one area for the purposes of designation and ownership, is in fact made up of four quite distinct sub-areas. These areas have developed differently due to their location, aspect and role in relation to the Cathedral. Separately they range from grand sweeping landscapes with views extending to the Malverns, through Green Squares, to intimate residential landscapes. Together they make one of the most diverse and beautiful Cathedral Precincts in England.
- 2.2.3 The four landscape character areas are outlined below and on the adjacent plan, and are described in more detail in the following pages.
- 2.2.4 This Landscape Masterplan recommends that any proposed changes to the precinct's four landscape character areas should be managed carefully to retain and enhance their distinctive character
 - It also recommends that further work is carried out to define the character areas and develop policies for includion in future Conservation Management Plans.

Precinct landscape character areas				
Old Palace gardens	Riverside Gardens and West Front	College Green	College Yard	
characterised as the garden of the Bishops of Worcester, with a grand forecourt and hedged formal lawn, with adjoining herbaceous borders and orchard terraces	characterised as a promenade land- scape among ruins, and a gathering point at the west front, where people enjoy the fine views over the river and to the Malverns, and relax on lawns and terraces. Long term aspiration to extend promenade gardens north to Old Palace riverfront.	characterised as a tranquil tree- lined lawn, surrounded by enclosed gardens and yards, where visitors en- counter the monastic history of the Cathedral, and its continued activity in the present day.	characterised as a "green square", a place of welcome, a place where the city remembers its people, and where the Cathedral and city come together to mark the yearly cycle of events.	

2.1 Worcester Cathedral Precinct Landscape Character Areas



2.3 Old Palace and Gardens Character Area



Location

 characterised as the garden of the Bishops of Worcester, with a grand forecourt and hedged formal lawn, with adjoining herbaceous borders and orchard terraces



key elements

2.3.1 Key Stages in Historical Development

The Old (Bishop's) Palace has occupied this site since the eleventh century. It sits at the edge of a level plateau of land which slopes steeply down to the edge of the River Severn, some 13m below. This strategic location, situated between the City to the north and the Cathedral to the south perfectly describes the role of the Bishop in medieval times as a powerful cleric and politician, with responsibilities both spiritual and temporal and both within the Cathedral, and beyond in the diocese and the nation.

The Palace grounds are separated from the Cathedral Precinct by a high perimeter wall of brick and stone with gates accessing the city in the north east, the Cathedral in the south, and the river via a Watergate in the west.. The wall seems to have persisted in this layout for many centuries, with only minor changes affecting the gated access to the city. The high wall ensures that the Old Palace is secluded and, except from the west, is mostly screened from view.

Within the grounds, changes to the gardens have been numerous and radical, as Bishops have come and gone The earliest plans date from the mid-18th century, but it is known that in the early 18th century outhouses including a gatehouse, stables and bowling alley were cleared away.

By 1741, the gardens are depicted in an informal layout with random trees, lawns and curving paths. The plan of 1796 shows the aftermath of extensive redesign in a

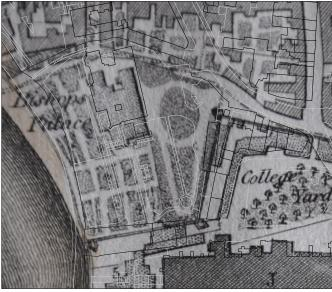


John Doherty Plan of Worcester 1741

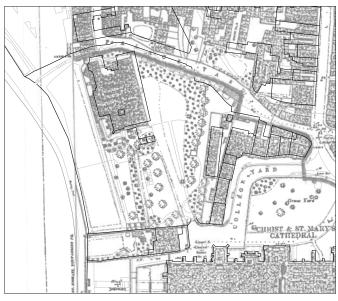
more formal and elaborate arrangement of rectangular planting beds, and an oval forecourt which presumably harmonised visually with the rebuilt west façade.

By the late 19th century the landscape design had become once more less geometric with a wide tree belt planted along the closed off boundary to the City, with the primary access being through the south gate from the Cathedral Precinct. By this date the elaborate terraces and walks immediately south of the Old Palace were well established.

In 1948 the Bishop vacated the Old Palace and was replaced by the Dean; the garden gate to the city and the newly created Deansway street was opened up.



Plan in Green 1796



1885 OS Map

2.2.3 Key Characteristics

- Sense of enclosure and seclusion. The high wall effectively screens off the city and cathedral precinct to the east and south
- Grand House and Garden. The long rhythmic Palace frontage facing the forecourt is balanced in scale by the long lawn extending south. The tall mature trees on the east boundary provide vertical proportion on a grand scale.
- Calm formal lawn : a place for parties, games and gatherings.
- Intricate transitions. The intricate garden areas, particularly the terraced walks to the west side of the lawn, and the planting beds under the mature trees to the east side, mark the transition between major spaces and enhance the contrast between spaces.
- surprises and contrasts: a walk through the grounds reveals three contrasting spaces (forecourt, formal lawn and riverside lawn).
- Materiality: crunchy gravel, flaky stone steps and brick walls, grand Beech, sculptural Mulberry, clipped yew, warm timber summerhouse, exuberant herbaceous wall planting

Detractions

- Forecourt, formless swamped by cars
- compromised by subdivisions
- lack of accessibility







Bishops Palace Lawn







Rose Garden

Terrace Garden





View showing terrace overlooking the river Severn

2.2.4 Key Actions and Policies

- retain sense of secluded grand mansion and garden
- 2. enhance contrast between spaces by:
 - decluttering main spaces
 - refreshing planting and hard landscape in transition areas
 - reinforcing hedge structure to screen clutter
- 3. Trees: long term management to retain grand scale to east boundary, medium scale to terrace to allow more westerly light
- 4. Terraces: simplify to create orchard with wildflower / herbaceous understorey, with evergreen shrubs for winter inerest Explore possibility of access improvements
- Forecourt and Gate: rationalise car park layout to bring order and hierarchy to forecourt, and balance with Old Palace Eastern Facade and entrance.
- 6. Paving and Entrance to Precinct repave path through lawn with yorkstone surface for improved accessibility.




2.3 Riverside Gardens and West Front Character Area



 characterised as a promenade landscape among ruins, and a gathering point at the west front, where people enjoy the fine views over the river and to the Malverns, and relax on lawns and terraces. Long term aspiration to extend promenade gardens north to Old Palace riverfront.





2.3.1 Key Stages in Historical Development

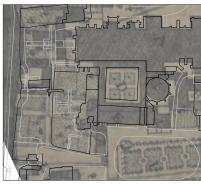
The Riverside Gardens which extend the full length of the Precinct on its western side comprise:

- the riverside lawn of the Old Palace, which appears to have been a garden since at least the mid 18th cenury
- the Bishops Garden, the private residence of the Bishop of Worcester.
- The West Front Terraces, a series of stepped terraces rising to the west (processional) entrance to the Cathedral. This area is the result of extensive clearance of buildings which took place in the mid 19th Century. Thought to be in response to changes brought about by Church Commissioners, the clearance coincided with restoration works to the West Front and resulted in a publically accessible riverside promenade garden. However, there is no evidence that this landscape work formed part of a wider landscape plan.
- Reredorter, Dark Alley and Lawn. The lawn south of the ruins of the Reredorter appears to have been open garden since at least the mid-18th century. The clearance of buildings over the Reredorter in the 19th century provided the opportunity to connect the lawn to the south with the West Front terraces via steps to the west and east sides of the ruin.

The steps to the east side extend through a narrow shady passage, and is known as Dark Alley.



John Doherty Plan of Worcester 1741



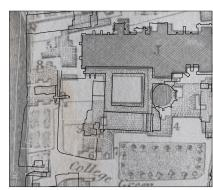
John Doherty Plan of Worcester 174



John Farington 1792



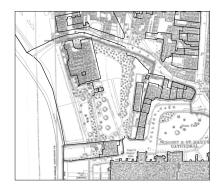
Plan in Green 1796



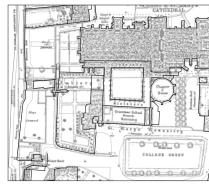
Plan in Green 1796



after 1872



1885 OS Map



1885 OS Map



promenade gardens end of 19th Century

2.3.2 Key Characteristics

- Sense of sweeping openness, of dramatic grand buildings high above sloping lawns and the bright reflected light from the westerly sun over the river.
- Riverside setting, a landscape of willows, swans and flooding, of change, and a corridor connecting with mountains and the sea
- a landscape for strolling, promenading. lying on sunny grass.
- viewing from prospects catching glimpses of bridges, church spires, framing views to river, and surprise views to distant hills.
- Walls (some with parapets too low) as landscape elements, retaining ground in terraces
- trees seen individually, with openness between,
- clearly defined paving stone and brick edgings and kerbs framing panels of bland open lawn like municipal pitches and dull asphalt paths











2.3.3 Key actions and Policies

- Manage landscape areas to maintain sense of openness, and grand sweeping landscape character
- Grass and Lawns: diversify lawns by introducing wilflower plants, and managing lawn cutting to create more interesting and attractive grassy slopes.
- Tree Planting: carefully manage tree planting to retain sunny aspect and open views.
- resurface and lower pavings: restore edgings and

kerbs and resurface asphalt in lighter tones, and consider permeable paving.Lower pavings behind riverside wall to ensure adequate parapet height.

- improve access for all; consider the following projects:
 -Northern Access: provide access from the riverside
 walk or from Copenhagen Street car park; ensure any
 walking route follows the riverside wall.
- West Front : provide terrace connecting North Porch

with West Door; integrate with processional route.

- Southern Access : provide shallow gradient ramp access to Reredorter Lawn and Watergate, through Dark Alley
- develop connections between lawna and garden areas to create linear riverside "park"

2.4 College Green Character Area







 characterised as a tranquil tree-lined lawn, surrounded by enclosed gardens and yards, where visitors encounter the monastic history of the Cathedral, and its continued activity in the present day.

2.4.1 Key Stages in Historical Development

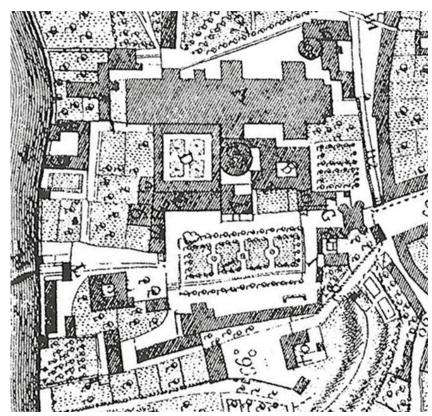
The Cathedral at Worcester was established on the east bank of the River Severn and on the southern side of the town; these factors have constrained the development of the precinct.

From its founding in c.680, the Cathedral was considerably enlarged between 1062 and 1089 jnder Wulsftan, and the community of monks was established as a Benedictine Cathedral Priory. To the south and west of the Cathedral. cemeteries were built over by monastic buildings. Centred on the Cloister and Chapter House, ranges of accomodation, including the Reredorter, Priors' and Guesten House, enclosed a series of green courtyards, interconnected by passageways or "slypes". The gardens would have been productive, and included herb gardens and orchards.

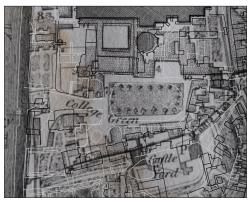
The Normans built Worcester Castle to the south of the Cathedral, and it was not until 1217 that the Precinct was extended over the bailey to its current alignment. After the dissolution of the Priory in 1540, the buildings were occupied by the new ranks of Dean, clergy and teaching staff and their families. Over the following 200 years many of the functional aspects were moved outside the Precinct, and the courtyards were made into private gardens.

In the Plan of Worcester, splendidly drawn by John Dougherty in 1741, the graphic shows a wide variety of garden types, from lawns dotted with trees, through formal gardens with allees, to orchards and, in the large space at the centre, bynow called College Green, a rectangular tree-lined garden subdivided into four smaller spaces interspersed with roundels.

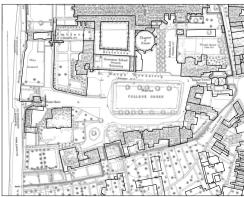
At the end of the 18th century the overall layout of the



John Doherty Plan of Worcester 1741



lan in Green 179



1885 OS Map

area remained broadly the same, (although the College Green gardens appear to have been simplified), as was its character of gardens enclosed by high walls, domestic and college buildings.

From the 1830's onwards England's Cathedrals underwent a series of reforms aimed at redistributing wealth to the wider church; at Worcester, these reforms resulted in the reduction in number of canons from ten to

four, and the demolition of several houses, the Guesten Hall, and almost all of the monastic structures on the west side of the Cathedral. The buildings were replaced by open landscape areas, some being planted (such as the tree lined avenue alongside the Chapter House visible in the 1885 plan).

The layout of 1885 is substantially the same as today.

2.4.2 Key Characteristics


- tranquil lawned greens shadowed by mature trees, redolent of the archetypal English Cathedral Close (criss-crossed by clergy, tutors, students, and maintenance staff).
- sense of continuity, of peaceful decay (ruins) and renewal (school life)
- enclosed by characterful building frontages with a variety of heights and styles.
- simple spaces framed by elaborate, intricate borders.
- sounds of bells, chatter, birdsong











2.4.3 Key actions and Policies

• continue to manage the College Green area as a beautiful tranquil landscape of elegant gardens, lawns and mature trees

"create circuit walk round Cathedralreorganise works yard... ..repoen slype south entrance... ...connections to river 'behind the scenes tours"

- recreate a range of gardens of different character and content, as an evocation of the domestic and sustainable life of the Cathedral; interpret the history of the Cathedral and its monastic origins
- resurface pavings in lighter buff tones to create a more pedestrian-friendly looking place in which vehicles are permitted but do not dominate
- encourage active travel by providing cycle hoops; reduce vehicle dominance by gradually reducing car parking.
- Lighting : develop lighting strategy.



2.5 College Yard Character Area




 characterised as a "green square", a place of welcome, a place where the city remembers its people, and where the Cathedral and city come together to mark the yearly cycle of events.



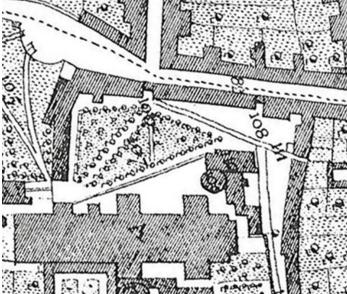
2.5.1 Key historic development The north side of Worcester Cathedral is known as College Yard, and is where the Cathedral meets the City; it was for centuries the city cemetery for Worcester. and lay people were buried here.

The Precinct was originally enclosed by buildings facing outwards to the city, and accessed through two gateways - College Gates at the south end of High Street, and Lich Gate, north of the east end of the Cathedral.

In 1741, Dougherty's Plan shows the cemetery as a trapezoidal treed greenspace, traversed by a direct tree-lined path connecting College Gates to the North Porch entrance to the Cathedral. It also shows the Parish Church of St. Michaels, and the remains of the Catehdral bell tower. The latter was mostly demolished after damage in the Civil War. The Church lasted until the early 1800's when it made way for a new road, College Street, which was planned by the Upton Turnpike Commissioners as a means to divert traffic bound for Worcester Bridge from the heavily congested Lich Street. The cutting of College Street through the Precinct completely changed the relationship of the Cathedral to the City beyond. College Gates were widened and into the graveyard poured the noise and disrup-









tion of traffic. The 1885 plan shows the graveyard as an informal design, with a variety of trees set informally on a lawn, presumably to allow views to the north side of the Cathedral.

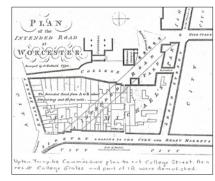
In the early 20th century two large stone Memorials, one commemorating the fallen of the Boer War, the other those of the Great War, (and later WWII) were installed on the lawn, consolidating the role of College Yard as a place where the City of Worcester comes to remember.

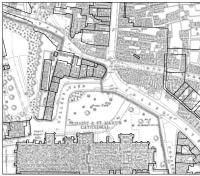
Traffic works in the 1940's resulted in the creation of Deansway, to the north of the Old Palace, and a roundabout on the site of College Gates. This was followed by the complete destruction of the buildings on the north east side of the precinct to make way for the Lychgate Shopping Centre and widening of College Street to create a dual carriageway.

Today this highway brings continuous noise and intrusion, and effectively severs the Cathedral from the City.



Plan in Green 179





1885 OS Map

2.5.2 Key Characteristics

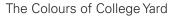
- three quarters of a Green Square, with huge Plane trees dwarfing the surrounding buildings (and competing with the Cathedral) and shadowing the lawn.
- reflected sunlight from the elegant, well-proportioned buildings behind their raised yorkstone footway
- a place of commemoration, where the stone memorials express a sombre atmosphere, intensified by the shadows of the trees and the north side of the Cathedral.
- a noisy, complicated space for pedestrians to use, dominated by the brash landscape of Cathedral Square and busy College Street, and with ony one crossing point. (although plenty of pedestrians jaywalk across the road)
- a place that lacks a welcome, and mostly obscures views to the Cathedral entrance at the North Porch. A place with confusing signage, poorly maintained paving and immobile gates.
- an almost continuous parade of delivery vehicles flyparking while waiting for fast food pickups.













Landscape Projects | Landscape Architects

2.5.3 Key Actions

- Improve the sense of welcome extended to all visitors. Provide reassurance that they have arrived somewhere special, and point them to the North Porch.
- reinstate a direct, level, walking route to the North Porch, and consider providing seating under the Plane trees to provide a place for a rest in friendly, overlooked surroundings.
- Create a dignified, high quality stone surface at North Porch, as a place to meet and greet.
- change the atmosphere of College Yard to enhance its "Green Square" character, bringing life, light and nature, and downplay the sombre, gloomy "Place of the Dead" overtones.
- create a proper setting for the memorials in relation to the street frontage - transform the remnants of theboundary wall to create a dignified threshold, suitable for wreath-laying and other ceremonies.
- Supplement with positive celebrations of Worcester peoples lives.
- Trees manage trees to allow more light, by reducing canopies and lifting crowns
- Lighting redesign and renew with low energy LEDs
- firm up the informal pathway round the east end of the Cathedral.
- Long-Term: encourage the reduction in width of College Street to a single carriageway, and provide a pedestrian "supercrossing" on the desire line at the south end of High Street. Provide additional crossing at College Precincts.



The Cathedral Precinct Landscape Improvements

3 Precinct Improvements

The landscape masterplan recommends the implementation of

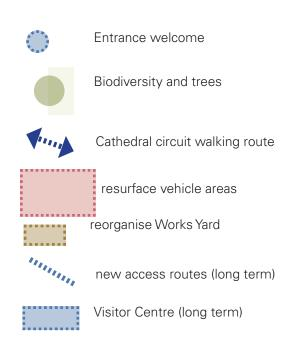
- precinct-wide measures and
- site-specific projects

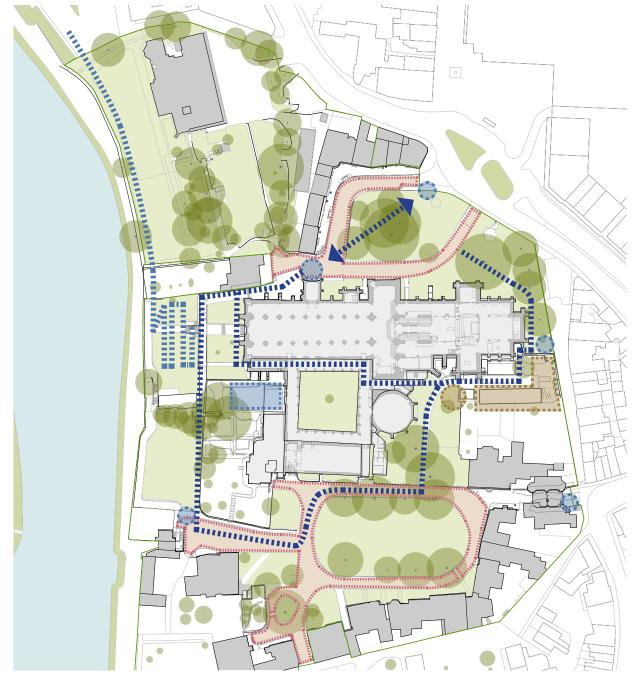
5.1 Precinct-wide recommendations:

The Landscape Masterplan recommends that changes are planned to the overall Cathedral Precinct which will enhance the sense of unity and coherence of the Precinct landscape, as follows:

3.1 Precinct-wide improveme	ents	
make the precinct and cathedral welcoming to all	"sense of arrival" better definition of entrance points and gateways	change surface materials; mark entrance points; provide welcome signage,
make the precinct and cathedral accessible to all	provide a level accessible walking route around the Cathedral	introduce coordinated signage, interpretation and wayfinding
make the precinct a safe and attractive place to enjoy being with other people	providing welcoming places for safe social interaction	bring activity to areas which are not overlooked. provide seats in places which are overlooked; reduce out-of-hours access to vulnerable areas
encourage active travel (walking and cycling)	encourage arrival by bus and train provide cycle hoops	discourage car parking within precinct; gradually reduce car park provision
make the precinct feel like a special and unique landscape (less "municipal")	differentiate the precinct from the surrounding streets	resurface roadways in light buff surface tones
make the precinct more resilient to change	increase biodiversity accomodate surface water	create habitats and nesting sites make swales and rain gardens
reduce energy consumption	update lighting to LED's	develop lighting strategy
Active Tree Management	address problem of overgrown trees / right tree-wrong place; with aim of improving setting / biodiversity/ climate change etc	develop creative tree management policy; involve stakeholders to explain gradual long term change
Improve waste management	rationalise works yard skips and bins introduce composting	eco-church encourage recycling / re-use of materials

3.1 Precinct Wide Improvements





3.2 Site-Specific Projects

3.2.1 The Landscape Masterplan recommends site-specific improvements in the key areas of the Precinct. These are identified as discrete localised improvements, but will also bring benefits to the wider landscape.

3.	3.2 Site Specific improvements				
1	College Yard: New direct route from High Street	"sense of arrival" provide definition of entrance	change surface materials; mark entrance points ; provide		
	to North Porch and West Front	points and gateways	welcome signage,		
		differentiate the precinct from the surrounding	introduce coordinated signage, interpretation and wayfinding		
		streets			
2	Cathedral West Front and Riverside access im-	providing welcoming places for safe social inter-	bring activity to areas which are not overlooked. provide		
	provements	action	seats in places which are overlooked; reduce out-of-hours		
			access to vulnerable areas		
		increase biodiversity	create habitats and nesting sites		
		accomodate surface water	make swales and rain gardens		
3	Cathedral South Side Access Improvements	provide a level accessible walking route around	resurface roadways in light buff surface tones		
		the Cathedral			
		rationalise works yard skips and bins	eco-church		
		introduce composting	encourage recycling / re-use of materials		

Site Specific Projects





3.3 College Yard: New route to North Porch and West Front

3.3.1 The visitors arriving from the High Street trying to find their way to the Cathedral entrance are confronted with a confusing, off-putting spectacle. There is no welcome signage, nor are visitors pointed towards the North Porch entrance, which is screened behind planting. Observational surveys show that many visitors turn round and retreat to the High Street.

If visitors do choose to press on, there is no direct walking route, and the nearby attractive yorkstone pathway ends, frustratingly, in a steep flight of steps. There is a need to implement a project which will provide a welcome, and encourage visitors to enjoy the Cathedral and its precincts.

- 3.3.2 This project sets out to:
- Improve visual links across the Yard to enhance the presence of the Cathedral in the city
- Improve the sense of welcome extended to all visitors. Provide reassurance that they have arrived somewhere special, and point them to the North Porch.
- reinstate a direct, level, walking route to the North Porch
- provide seating under the Plane trees to provide a place for a rest in friendly,

overlooked surroundings.

Improve surface water drainage to the cathedral perimeter

- Create a dignified, high quality stone surface at North Porch, as a place to meet and greet.
- change the atmosphere of College Yard to enhance its "Green Square" character, bringing life, light and nature, and downplay the sombre, gloomy "Place of the Dead" overtones.
- Trees manage trees to allow more light, by reducing canopies and lifting crowns
- firm up the informal pathway round the east end of the Cathedral.
- explore the opportunity to create a dignified setting for the memorials in relation to the street frontage transform the remnants of the boundary wall to create a dignified threshold, suitable for wreath-laying and other ceremonies.

commentary: trees





Contrasting views from High

l) late 19th C r) 2021



College Yard 1903

Trees in summer 202

Trees in summer 2021

The trees in College Yard contribute much-needed greenery into the southern end of the High Street. It is interesting to note how the trees have changed over time.

In the late 19th century, the trees were widely spaced, offering views through to the Cathedral, and the height of the trees related in size to the surrounding buildings, leaving the Cathedral clearly visible as the dominant building above all.

Today, in contrast, most trees, and in particular the three large London Plane trees in the centre of College Yard, are very much larger; as a result the Cathedral is obscured, and the relationship of the trees to surrounding buildings is altered.

Opportunity



6. continue walk through to West Front and Riverside



Sketch layout



College Yard: Entrance Path leading to North Porch: Plan 1741




Tewkesbury Abbey Entrance Path leading to North
Porch

Precedent

Until the mid-18th century a direct pathway connected the College Gates with the North Porch. Lined with regularly spaced planting, and leading across the cemetery, this walk may have appeared very similar to the entrance path at Tewkesbury Abbey



Existing : overgrown Yew and London Plane trees almost entirely obscure view through to North Porch



Proposed: New path connecting to North Porch; Plane trees crownlifted and Yews pruned back into shape.

Illustrative Project

- 1. Welcome to Worcester Cathedral
 - stone posts with signage
 - interpretation
 - level threshold
- New Pathway, leading directly to North Porch
- 3. Place for sitting under trees
 - circular paved area over root zone
 - curved timber and stone seats
 - view opened up to North Porch by
 - London Plane trees crowns lifted and reduced
 - Yew trees pruned back into small trees and topiary.
- 4. North Porch: new Yorkstone paved surface to extend out into College Yard, creating a threshold marking entrance, and providing a dignified setting for welcome, meeting and greeting before and after services.
- 5. Yorkstone path extended to West Front
- 6. Traffic management measures; drop bollard to control vehicle access.



3.4 West Front and Riverside access improvements

- 3.4.1 The Precinct of Worcester Cathedral is situated between the city centre and the Riverside. In recent years the Riverside has become an increasingly popular place for strolling. The walking route through the Watergate on the south side of the Cathedral is well-used, although it does not provide access for all, and the route to access the Cathedral and the City Centre is convoluted.
- 3.4.2. A direct route from the Riverside to the north of the Cathedral is desirable. It would connect the busiest part of the Riverside, around Copenhagen Street with the Cathedral entrance, and would form a circuit leading to the High Street. This would:

 enhance the experience of a visit to Worcester, by providing a circuit walk connecting the three primary assets of Worcester: Riverside, Cathedral, City Centre.

 bring many more visitors to the entrance to
 - bring many more visitors to the entrance to the Cathedral at the North Porch (and potentially to the West Door), leading to potentially increased visits to the Cathedral.

- 3.4.3. This commission examined the feasibility of establishing an accessible walking route. It notes that there are several constraints:
 - steep slope : the Cathedral is approximately 13m higher than the riverside walk
 - listed wall: the riverside wall of the Precinct is listed grade 2*, so any new path should avoid affecting the wall.
 - different ownerships; while the Dean and Chapter own the majority of the riverside areas of the Precinct, the Bishops House, situated in the middle of the riverfront, is owned separately.
- 3.4.4. Several routes for the potential riverside connection were considered and are summarised on the plan adjacent.

Key

- A West Front Terrace
- 3 West Front Garden
- B Potential Visotor Centre Location
- 4a Dark Alley
- 1a North Porch Entrance
- 4b West Steps
- 1b West Front Entrance Door
- 5 South Watergate
- 2 North Watergate
- Old Palace Garden



3.4.5 Potential access from riverside walk to Old Palace Gardens

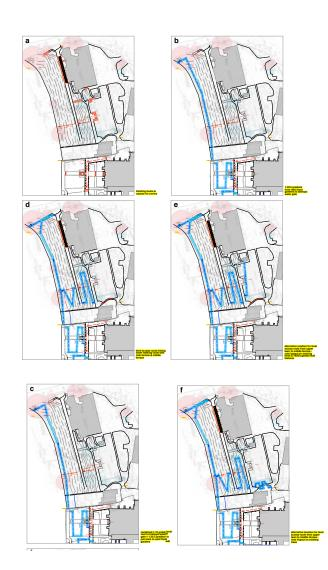
In developing a route which would be suitable for disabled access alternative routes were reviewed.

The 13m level change proved insurmountable without extensive landscape impacts in the Old Palace Garden; routes via 2a were deemed unfeasible.

A route which gently rises with the ground adjacent to the Riverside wall would seem feasible, and could be extended to the West Front via processional staircase. This would be subject to agreement of all landowners.

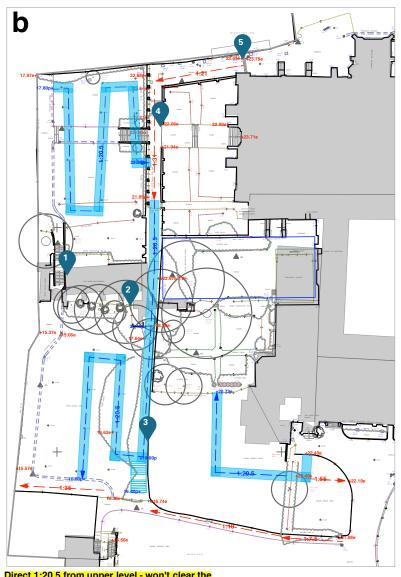
The creation of a level terrace at the West Front (A) would provide a level route from College Yard to the West Door.

The garden south of the West Front would seem to be a feasible location for a Cafe / toilet / visitor centre, and would overlook the Reredorter garden.






Illustrative Plan of Old Palace Garden riverside walk.











Direct 1:20.5 from upper level - won't clear the archway/ allow head height

3.4.6 Potential access from riverside walk through Dark Alley

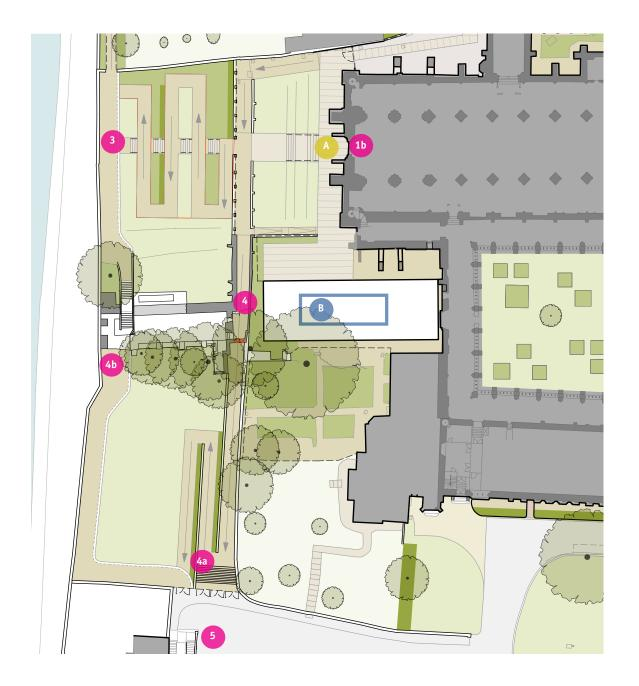
The Dark Alley (4) is a narrow path or passageway open to the sky, which links the Lower Reredorter Green with the West Front. Studies show that it may be possible to establish a gently sloping disabled accessible route through this area, although there would need to be some adjustment of stone steps and a concrete lintel dating from 19th century.

Access to West Front (A)

The processional route to the West Front (3) includes several flights of steps. Studies show that it may be possible to establish a DDA compliant route, and that a wider terrace outside the West Door A, as a gathering place, is also feasible, subject to further investigation and design developement.

Potential Visitor Centre B

The Lawn area to the south of the West Front and Slype seems to be an excellent location for a visitor centre / cafe / toilet facility, which could link with floor levels in the Cloister and south side of the Cathedral , and via a shallow gradient to the level of the West Door and North Porch. subject to further investigation and design developement.



3.5 Cathedral South Side access improvements

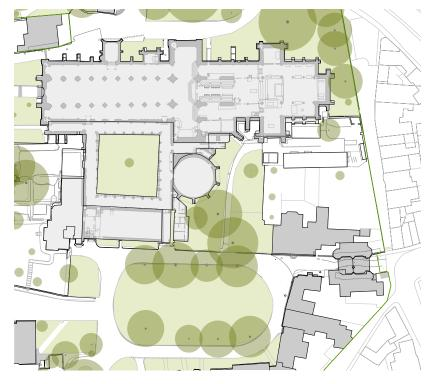
- 3.5.1. Currently visitors wanting to walk round the south side of the Cathedral have to leave the Precinct via the Edgar Tower, and negotiate steps at the south end of College Precinct.
 - Observational surveys show that many visitors walk to the Works Yard entrance before realising that there is no through route and frustrated, turn back.

 The entrance to the Works Yard is clut-
 - tered with unsightly skips and waste storage bins
- 3.5.2 An improvement project which will provide the walking route round the south side of the Cathedral could reorganise the Works Yard, and address the confusion over access. In addition there are opportunities to develop visitor facilities and which could provide an insight into the "back of house" working which support the Cathedral.









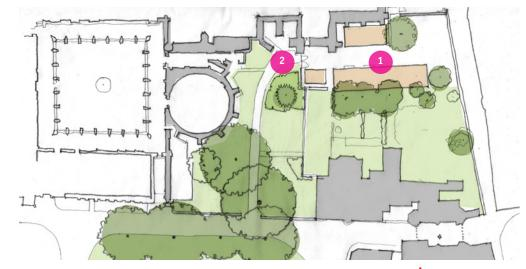




Precedent: Hereford cathedral has a covered area in the Cathedral Close where masons carry out some of their work in view of the public.

Existing Layout

- 1 Works Yard
- 2 skips and bins



Proposed Layout

- 1 Works Yard reorganised
- 2 skips and bins relocated
- Railings reinstated and lockable gat
- visitor interpretation



3.4.6 Potential access improvements to Cathedral South Side

The existing gate (1) at the south corner of College Yard provides access.

In the past the south end of the Chapter House Green (B) was gated (2). It is proposed that the gate and adjacent railings are reinstated, allowing control over access to this area out of hours.

A dedicated pedestrian route could be provided with gates (1 - 4a) allowing both access and the opportunity to reveal the excellent work being undertaken by the Masons and Carpenters in the Works Yard. An interpretation centre could be situated on the site of the existing north shed (3)

The Works Yard (A) would be reorganised, and moved slightly southwards, with a new entrance gate (4b) and rationalised waste storage.

The garden to the Guesten House would be reorganised.

The creation of enclosure and control to the Chapter House Green (B) would make it possible to include additional landscape features, such as herb garden and other growing spaces which could contribute to the eco-church aspirations, and provide material for interpretation relating to former monastic uses.



4

The Cathedral Precinct Illustrative Landscape Masterplan

4.0 The Illustrative Landscape Masterplan

4.1 The landscape masterplan projects outlined in the 4.2 previous chapter can be implemented in whole or in part, over various timescales, according to funding and other constraints.

Their implementation will typically involve the following process:

- Consultation: with statutory authorities including CFCE, the FAC, Historic England, Worcester CC., and with local interest groups, neighbours.
- surveys, including intrusive surveys, to test below ground conditions and other potential constraints, in order to inform a working methodology.
- further detailed design development, costing, risk management and project planning
- Approvals approval of implementation of final proposals relating to Planning Approval, Listed Building Consent, Tree Works Consent and Scheduled Monument Consent.
- Implementation.

In light of the above sequence, in which many parties contribute to the design development of proposals, it is not possible at this early stage to clearly define the detailed elements and layout of the proposals included in the Landscape Masterplan

4.2 The plan shown opposite is included as an illustration of the potential outcomes from the implementation of the recommendations in this document.

Summary of Recommendations

It is recommended that the CMP is updated to include a history of the Precinct, its significance as a landscape, and policies for its future management

TBC

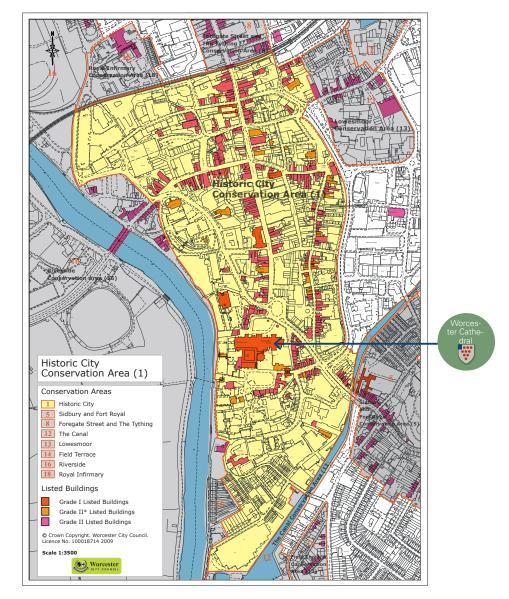
4.1 Illustrative Masterplan

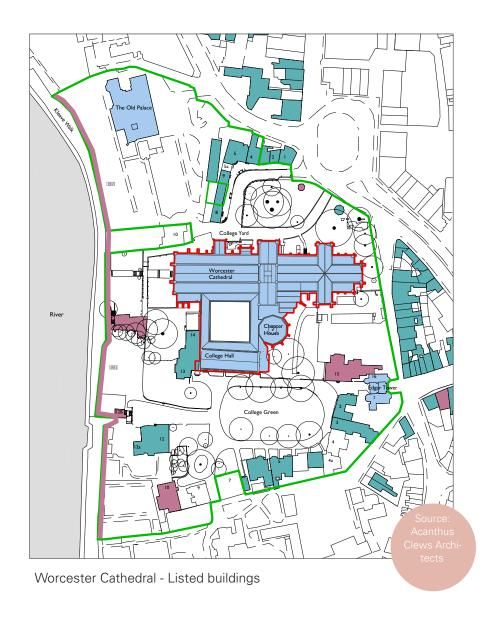


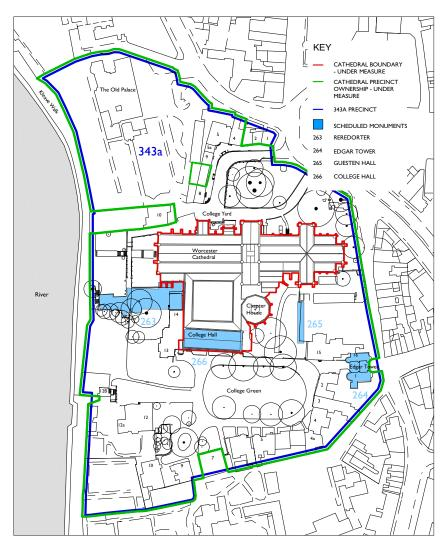
Appendix



> PLANNING CONTEXT > LOCAL PLAN

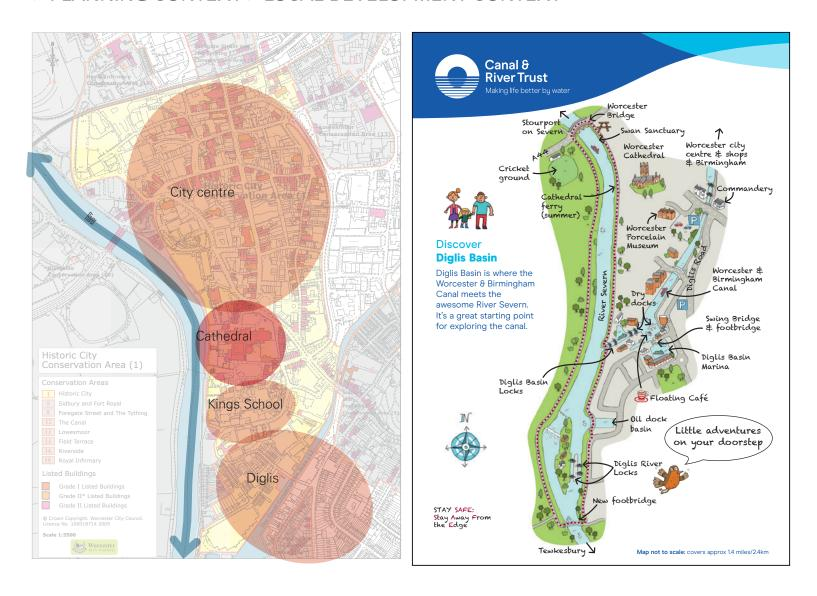






Worcester Cathedral - the "Green Line" and Scheduled Monuments

> PLANNING CONTEXT > LOCAL DEVELOPMENT CONTEXT



> PLANNING CONTEXT > LOCAL DEVELOPMENT CONTEXT

Worcester Masterplan node A vision for Worcester Masterplan consultation October 2018 Public realm

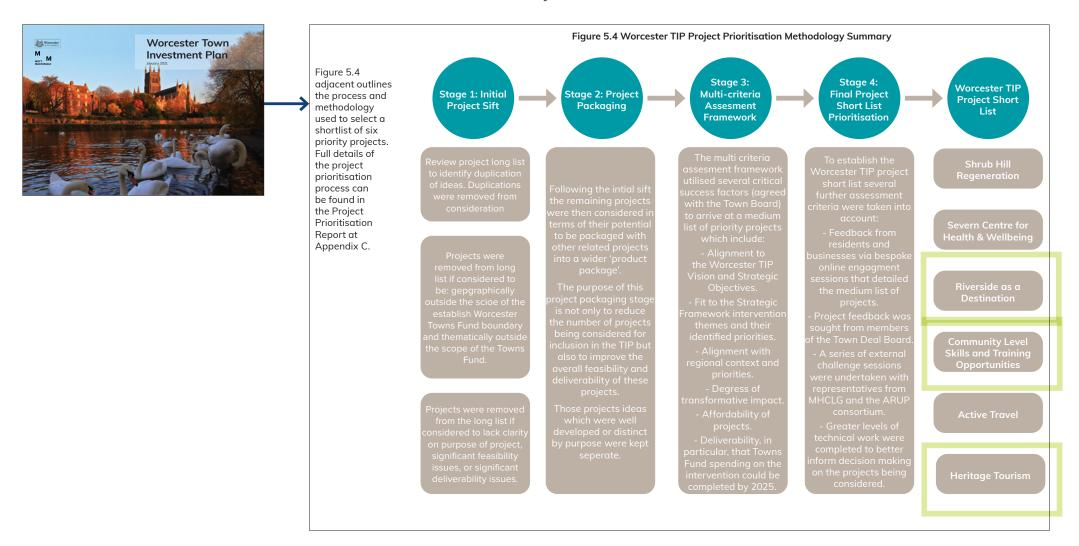
> PLANNING CONTEXT > LOCAL DEVELOPMENT CONTEXT

Town Investment Plan: District Quarters



INTRODUCTION > PLANNING CONTEXT > LOCAL DEVELOPMENT CONTEXT

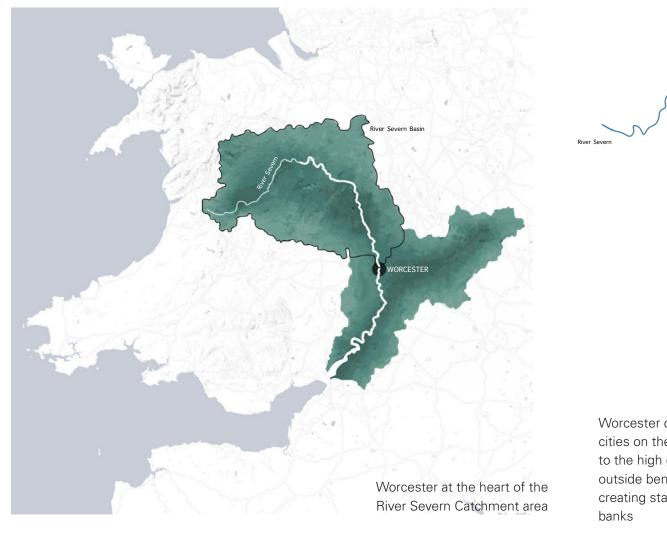
Town Investment Plan: Projects

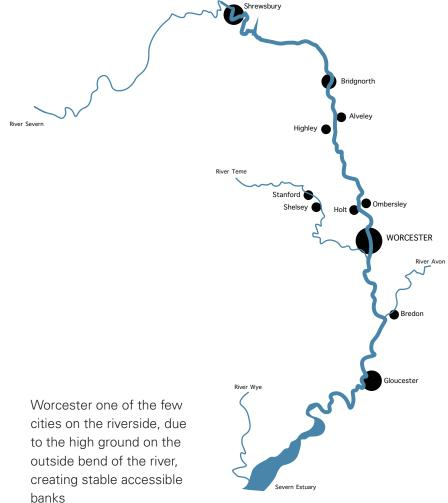




> LANDSCAPE CONTEXT > THE RIVER SEVERN

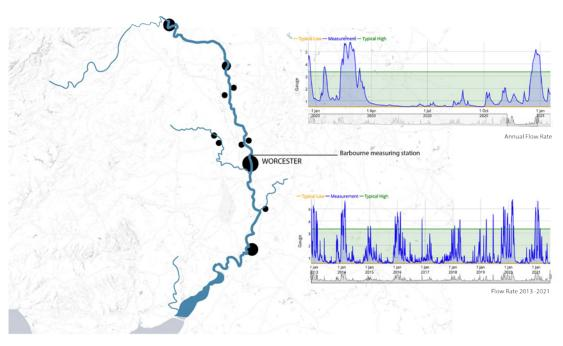
Landscape of flooding





> LANDSCAPE CONTEXT > THE RIVER SEVERN

Landscape of flooding



The usual range of the River Severn at Worcester (Barbourne) is between 0.55m and 3.35m. It has been between these levels for 90% of the time since monitoring began.

The typical recent level of the River Severn at Worcester (Barbourne) over the past 12 months has been between 0.47m and 5.73m. It has been between these levels for at least 150 days in the past year.

The bishop had a part of the River Severn at Worcester (Barbourne) over the past 12 months has been between 0.47m and 5.73m. It has been between these levels for at least 150 days in the past year.

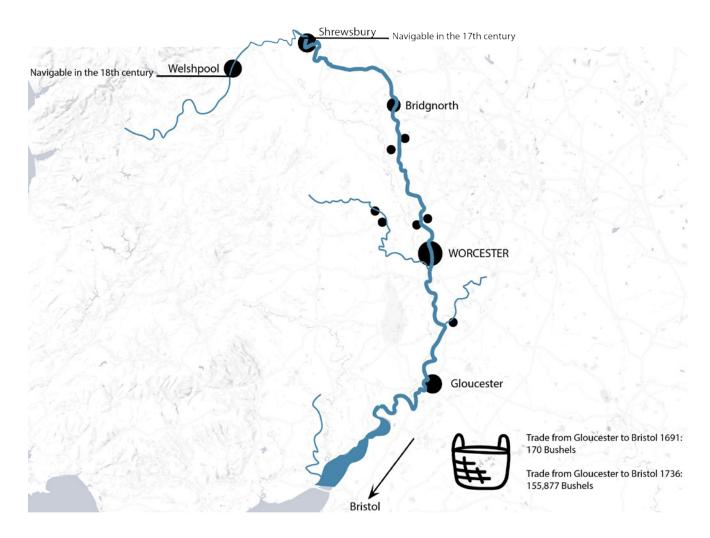
Landscape of Precinct could add biodiversity to the river corridor; treat as a "Dry River Bluff" close to but above flood zone





> LANDSCAPE CONTEXT > THE RIVER SEVERN

Worcester: centre of a an extensive network of cultural / economic exchange

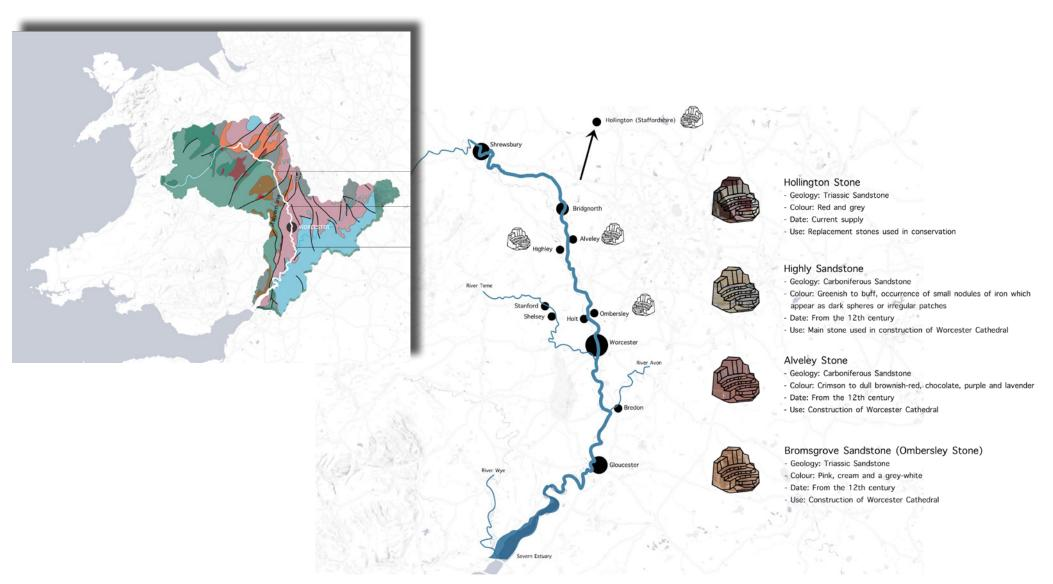




Source: https://worcestercathedrallibrary.wordpress.com/2020/07/24/worcester-cathedral-monasterys-medie-val-ship/

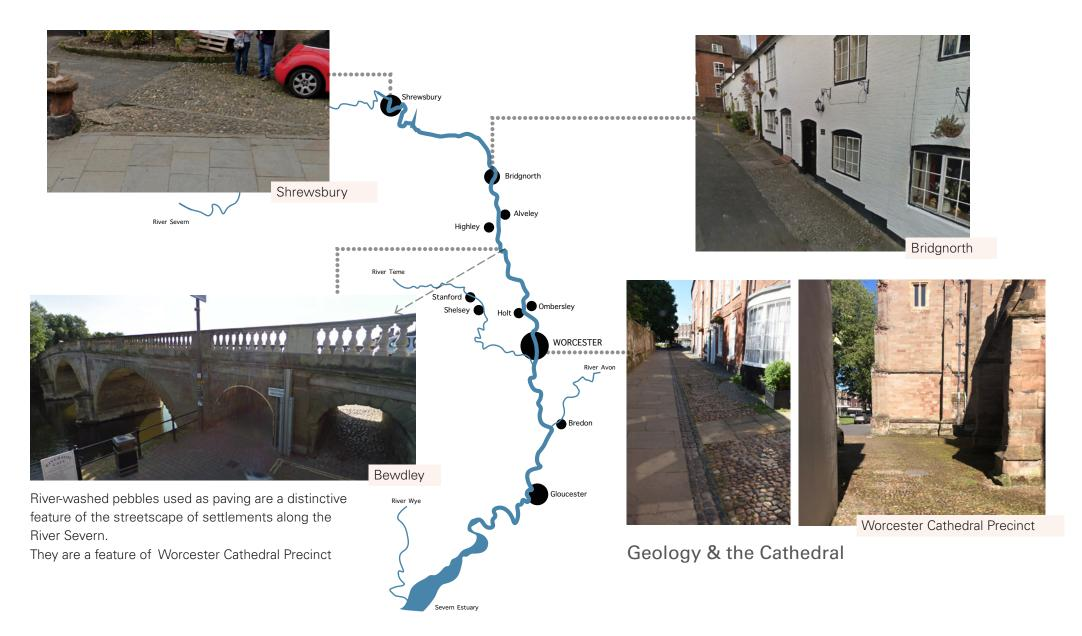
Worcester Cathedral built, operated and maintained its own ship to convey building stone from sources along the River Severn, during the major building phases of the 12th and 13th centuries

Geology & the Cathedral



Stone quarries which supply Worcester Cathedral stone

> LANDSCAPE CONTEXT > SEVERN BASIN





> URBAN CONTEXT > CITY CENTRE













> URBAN CONTEXT > RIVERSIDE





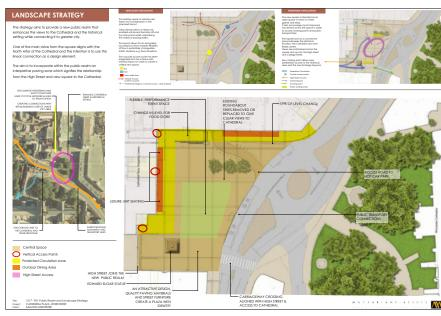






> URBAN CONTEXT > CATHEDRAL PLAZA/ SQUARE







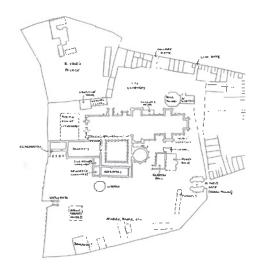







CATHEDRAL PRECINCT > HISTORIC DEVELOPMENT > MONASTIC ORIGINS

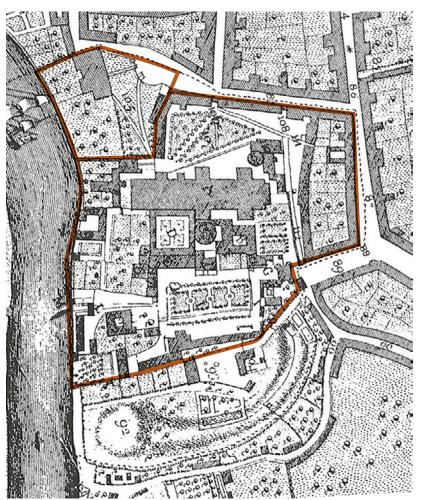




Precinct plan: Early monastic

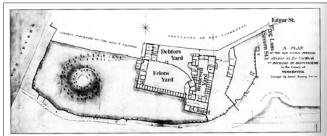


The cathedral depicted in 1672. The bell tower had been taken down some years before this engraving was made, the lead sold and the money used to repair war damage (WRO b899.31 BA3156/2)





John Doherty Plan of Worcester 1741

CATHEDRAL PRECINCT > HISTORIC DEVELOPMENT



Mainly's map c.1822 of the castle site showing the layout of the county gaol (WRO f899:38 BA 866/22, with permission from Worcestershire Archaeological Society)



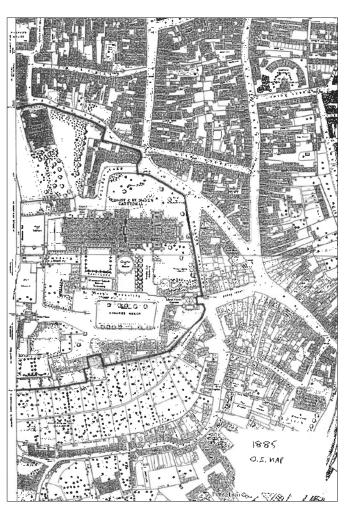


The 'Dungeon Hill' behind which lay the county gaol, taken from S.& N. Buck's engraving 'The South-west Prospect of the City of Worcester'

CATHEDRAL PRECINCT > HISTORIC DEVELOPMENT








1885 OS Map




WEST FRONT & RIVERSIDE > HISTORIC DEVELOPMENT













South Quays






19thC



Paul Sandby 1778





JMW Turner 1836 Tate



College Street late 1960's



College Street late 1960's



CATHEDRAL PRECINCT > CURRENT CONDITION > CATHEDRAL PRECINCT WALL
















CATHEDRAL PRECINCT > CURRENT CONDITION > PRECINCT PAVING


























CATHEDRAL PRECINCT > CURRENT CONDITION > PRECINCT STEPS AND EDGINGS


















Landscape Projects | Landscape Architects

CATHEDRAL PRECINCT > CURRENT CONDITION > PRECINCT GATES | BOLLARDS















Landscape Projects | Landscape Architects

CATHEDRAL PRECINCT > CURRENT CONDITION > PRECINCT SIGNAGE













CATHEDRAL PRECINCT > CURRENT CONDITION > FEATURES









Landscape Projects | Landscape Architects

CATHEDRAL PRECINCT > CURRENT CONDITION > TREES & PLANTING









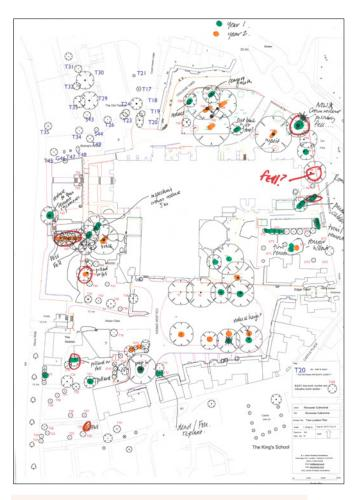








Landscape Projects | Landscape Architects



Most recent survey / application - 2019/ 2020

	Description of Tree Works at Worcester Cathedral.					
No	Species	Proposed Work	Reason			
1	Tree of Heaven	Reduce North facing canopy by 2 mtrs and remove lower limb.	North canopy is in close proximity to Cathedral building			
2	Rowan	Reduce crown by 10%.	In order to re-shape tree after dead wood is removed.			
3	Lime	Crown lift to 4mtrs, reduce crown by 20% and epicormic growth annually.	Canopy is low over lawn area and minor cavity within canopy			
4	Lime	Remove lower hanging branches.	Lower branches hanging over lawn area.			
5	Lime	Remove lower hanging branches.	Lower branches hanging over lawn area.			
6	Lime	Remove lower hanging branches.	Lower branches hanging over lawn area.			
8	Lime	Reduce crown to previous pruning points and thin by 20%.	Severe stem exudates with associated bark necrosis.			
12	Silver Birch	Fell and replace.	Tree is dead.			
14	Ash	Re-pollard to previous points and prop up lower limb.	In order to reduce weight of canopy due to multiple cavities.			
G15	Mixed Group	Remove all self-seeded trees and bushes.	Area is overgrown and growing in direct contact with historic wall.			
T16	Cherry	Fell and remove stump.	Tree is dead.			
T21	Hawthorn	Fell and remove stump.	Tree is dead.			
T22	Holly	Fell and treat stump.	Tree is growing in direct contact with historic wall.			
G33	Holly x 4	Reduce all trees to height of 1.5mtrs and retain as hedge.	Trees originally formed part of hedge but have been allowed to mature.			
T35	Holly x 3	Fell and remove stumps.	Trees are inhibiting the growth and shape of T36 Yew.			
T36	Yew	Reduce height by approximately 3mtrs and crown by 50%.	Tree is growing in direct contact with building.			
T37	False Acacia	Pollard to height of approximately 4mtrs.	Tree is causing significant damage to the adjacent wall.			
T45	Holm Oak	Pollard to height of approximately 4-5mtrs.	Reduce weight of tree due to an occluded shear crack on base of trunk.			
T49	Yew	Fell and treat stump.	Tree is causing substantial damage to scheduled ancient monument.			
T50	False Acacia	Reduce height by approximately 4mtrs and reshape.	Visible Ganoderma brackets visible on the trunk.			
G51	Mixed Group	Fell and remove stumps.	To reveal structure as it's frequented by drug users and other undesirable			
T52	Holm Oak	Fell and remove stump.	Significant decay present on scaffold limbs, danger to general public.			
T56	Yew	Reduce height by approximately 5mtrs and reshape.	Previous stem failure causing decay to trunk.			
T57	Yew	Remove epicormic growth.	In order to inspect tree to defects.			
T58	Plane	Reduce canopy to NW by 3mtrs & use threaded rods to secure rubbing limbs.	Limbs over-extending to the NW and causing damage to T56 Yew.			
T59	Plane	Reduce canopy to NE by 6mtrs and height by 2mtrs.	Tree is leaning heavily to NE with historic cavity half way through trunk.			
T60	Plane	Reduce canopy to South by approximately 4 mtrs.	Reduce risk of damage as limbs are in close proximity to Cathedral.			
T61	Norway Maple	Fell tree and remove stump.	Location of tree causes issues to general public and access to Cathedra			
T62	Horse Chestnut	Pollard above previous point and re-shape.	Tree a number of cavities and is in close proximity to Cathedral.			
T63	Beech	Reduce height of crown by approximately 5mtrs and crown by 20%.	Reduce weight of crown due to multiple pruning wounds and large cavity			
T65	Lime	Remove epicormic growth annually.	In order to inspect base of tree for defects.			
T67	Hawthorn	Fell and remove stump. Replant a row of small but fastigiate ornamentals.	Tree is in a poor state of health.			
T68	Mulberry	Reduce SW facing upper limbs by approximately 2mtrs and re-shape.	In order to re-balance shape of crown.			
G69	Mixed Group	Remove all self-seeded trees and bushes.	Growing in close proximity to historic wall.			
G70	Leylandii x 4	Reduce height to roof level and re-shape.	Originally planted as hedge to hide workshop but allowed to mature.			
G71	Mixed Group	Reduce height of Yew trees to level of roof and re-shape others.	All trees are growing in close proximity to Cathedral workshop.			
G73	Mixed Group	Reduce limbs overhanging wall by College Precinct & remove small Willows.	To reduce risk of injury to the general public and protect historical wall.			

CATHEDRAL PRECINCT > CURRENT CONDITION > ECOLOGY & PLANTING



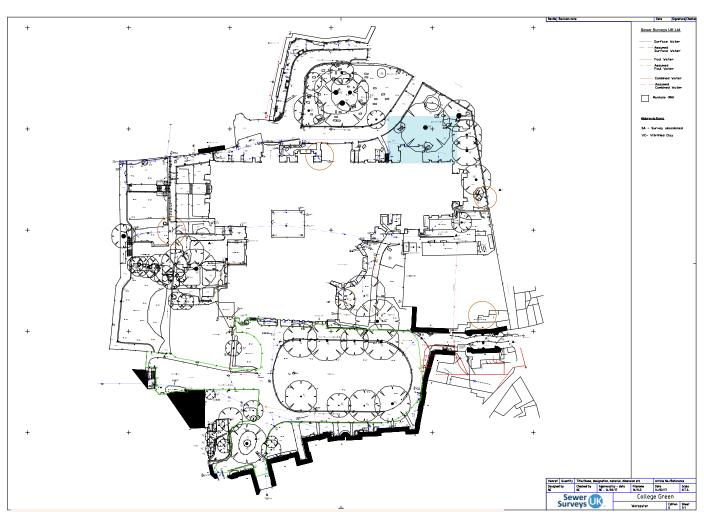
CATHEDRAL PRECINCT > CURRENT CONDITION > BLUE INFRASTRUCTURE











Plan of Combined Foul and Surface Water Drainage System

CATHEDRAL PRECINCT > CURRENT CONDITION > LIGHTING



Lighting in the precinct is not energy-efficient (Non LED) and in places is unevenly distributed

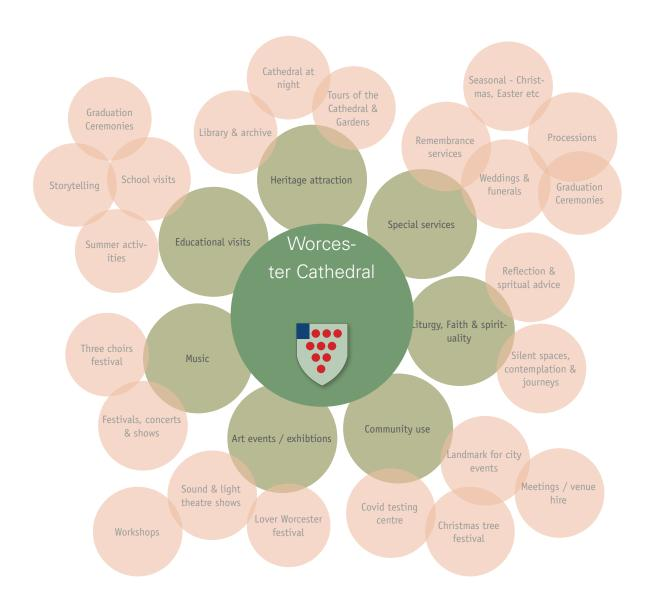
CATHEDRAL PRECINCT > ACTIVITIES & USES







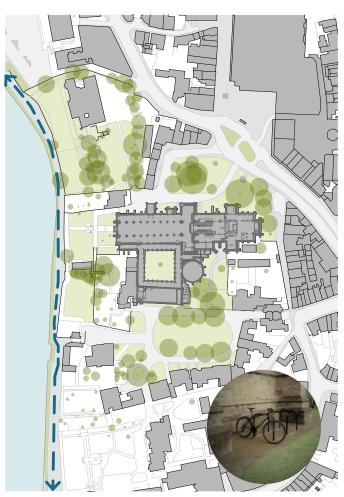




CATHEDRAL PRECINCT > CURRENT CONDITION > PEDESTRIAN ACCESS



Pedestrian movement



Cycle movement / stands



Access | issues

CATHEDRAL PRECINCT > CURRENT CONDITION > VEHICLE ACCESS











Vehicles / deliveries

CATHEDRAL PRECINCT > CURRENT CONDITION > WASTE MANAGEMENT













CATHEDRAL PRECINCT > MANAGEMENT | MAINTENANCE









Areas cited as 'Grot' spots

Landscape Architecture & Design

landscapeprojects

31 Blackfriars Road Salford Manchester M3 7AQ PHONE: 0161 839 8336 FAX: 0161 839 7155

EMAIL: postalandscapeprojects.co.uk